



# ADVANCING THE FLAGSHIP CAÑA BRAVA COPPER PROJECT IN PERU

CORPORATE PRESENTATION Q2 2025 www.westernmetallica.com

# **DISCLAIMER** - Forward Looking Statements

Forward-looking statements involve known and unknown risks, uncertainties and other factors which may cause the actual results, performance or achievements of WESTERN METALLICA RESOURCES CORP. (the "Company" or "WESTERN METALLICA") to be materially different from any future results, performance or achievements expressed or implied by the forward-looking statements. Such factors include, among others, risks associated with the Company's dependence on the mineral projects; the Company's limited operating history; general business, economic, competitive, political and social uncertainties; the actual results of current exploration activities; risks associated with dependence on key members of management; conclusions of economic evaluations and studies; currency fluctuations (particularly in respect of the Canadian dollar, the United States dollar and the Euro and the rate at which each may be exchanged for the others); future prices of gold and other metals; uncertainty in the estimation of mineral resources, exploration and development risks; infrastructure risks; inflation risks; defects and adverse claims in the title to the projects; accidents, political instability, insurrection or war; labour and employment risks; changes in government regulations and policies, including laws governing development, production, taxes, royalty payments, labour standards and occupational health, safety, toxic substances, resource exploitation and other matters; delays in obtaining governmental approvals or financing or in the completion of development or construction activities; insufficient insurance coverage; the risk that dividends may never be declared; and liquidity and financing risks related to the global economic crisis. Such forward-looking statements are based on a number of material factors and assumptions, including: that contracted parties provide goods and/or services on the agreed timeframes; that on-going contractual negotiations will be successful and progress and/or be completed in a timely manner; that no unusual geological or technical problems occur; that plant and equipment work as anticipated and that there is no material adverse change in the price of gold. Although WESTERN METALLICA has attempted to identify important factors that could cause actual actions, events or results to differ materially from those described in forward-looking statements, there may be other factors that cause actions, events or results to differ from those anticipated, estimated or intended. Certain of the technical information included here-in is compiled from third party sources, including ITGE (Spain Geological Survey) and archived data from previous work such as the location of nuggets at the Properties, historical estimates and other information that should not be relied upon or that are no longer accessible. The Company cannot guarantee the accuracy of the historical data. The following presentation contains data provided to WESTERN METALLICA. As such, WESTERN METALLICA has taken all reasonable care in reproducing the information herein. Material in this presentation may contain technical or other inaccuracies, omissions, or typographical errors, for which WESTERN METALLICA assumes no responsibility. WESTERN METALLICA does not warrant or make any representations regarding the use, validity, accuracy, completeness or reliability of any claims, statements or information in this presentation. Under no circumstances, including, but not limited to, negligence, shall WESTERN METALLICA be liable for any direct, indirect, special, incidental, consequential, or other damages, including but not limited to, loss of programs, loss of data, loss of use of computer of other systems, or loss of profits, whether or not advised of the possibility of damage, arising from the use, or inability to use, the material in this presentation. The information presented herein is not a substitute for independent professional advice before making investment decisions. This presentation may contain forward-looking statements, including but not limited to comments regarding predictions and projections. Forward-looking statements address future events and conditions and therefore involve inherent risks and uncertainties. Actual results may differ materially from those currently anticipated in such statements. Forward-looking statements contained herein are made as of the date of this presentation. There can be no assurance that forward-looking statements will prove to be accurate, as actual results and future events could differ materially from those anticipated in such statements. Accordingly, readers should not place undue reliance on forward-looking statements due to the inherent uncertainty therein. Mr. Joaquin Merino, P.Geo is a qualified person as defined by NI 43-101 and has reviewed and approved the technical data here-in.



# **OUR COMPANY** - Developing a Highly Prospective Copper Asset Portfolio



#### **COPPER FOCUSED**

WMS is operating in the world's 2nd largest copper producing country, well positioned to make a major copper discovery as it develops its significantly sized Cu-Mo porphyry project situated on the Eocene-Oligocene Belt of Northern Peru. Copper is a key element of critical mineral supply chains required for the energy transition.



# PROVEN MINING JURISDICTIONS AND DISCOVERY POTENTIAL

WMS properties are strategically located in mining-friendly jurisdictions, along geologically rich metallogenic belts known for polymetallic and gold mineralization. WMS flagship Caña Brava Project is located in the Peruvian Andes, along trend or close to, other large emerging copper discoveries, including Hudbay's Llaguen Cu-Mo deposit.



#### **EXPERIENCED TEAM**

WMS is led by a management team that holds in-country and international mining and geological experience, including VP Exploration and Director from Emerita Resources. The WMS Board is comprised of exceptional leadership with decades of executive experience in the resource and financial sector.



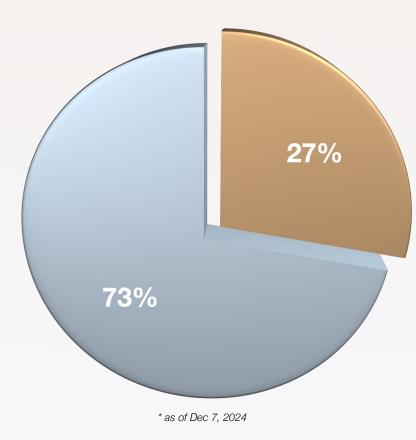


WHO WE ARE - Western Metallica Resources Corp. ("WMS") is an emerging copper exploration company developing a sizeable Cu resource through an impressive package of assets; a highly prospective porphyry asset in La Libertad, Peru, and a past producing copper mine in Andalusia, Spain. The Caña Brava Project is situated in the under-explored territory of a Cu-Mo metallogenic belt that hosts, to the South, world-class deposits such as MMG's Las Bambas Mine, Hudbay Minerals Constancia Project and Glencore's Antapacay Mine. Luz Maria, a primary porphyry prospect within the Caña Brava Project, is comparable in size to other major porphyry deposits such as Element 29's Elida and Southern Copper's Michiquillay.

* as of December 7, 2024	NUMBER OF SHARES
Shares Outstanding	82,561,975
<b>Warrants</b> (avg. \$0.06)	11,525,012
<b>Options</b> (avg. \$0.15)	6,275,000
Fully Diluted Shares Outstanding	100,361,987
Cash (CAD \$)	\$300,000
Market Cap	\$2.4 million

# INSIDERS ALIGNED WITH SHAREHOLDER INTERESTS







# **BOARD AND MANAGEMENT**

PETER IMHOF executive chairman	Mr. Imhof has over 23 years of experience working in the asset management business as lead or co-manager of +\$1.5 billion in assets, specializing in the Canadian Small Capitalization sector. Mr. Imhof's previous roles include Managing Director at Sceptre Investment Counsel (bought by Fiera Capital), Investment Strategist at Sprott Asset Management and Vice President at AGF Management. Mr. Imhof's expertise lies in funding small capitalization companies to take them through their next stage of growth. Over the last 15 years, Mr. Imhof has been a regular guest on BNN (Business News Network) and frequently quoted in the Globe and Mail, Financial Post as well as other business journals. Mr. Imhof is a Chartered Investment Manager.
GREGORY DURAS, CPA, CGA CHIEF EXECUTIVE OFFICER, CORPORATE SECRETARY & DIRECTOR	Mr. Duras has over 26 years of experience working in the resource sector and over 10 years of experience working as Chief Financial Officer for various publicly traded companies. Mr. Duras is the CFO of Northern Superior Resources and Emerita Resources, and has held the position of CFO at Consolidated Uranium (acquired by IsoEnergy Ltd.). Mr. Duras previously worked for Savary Gold Corp., gold exploration in Burkina Faso acquired by Semafo Inc., and Avion Gold Corp. which had mining operations in Mali and Burkina Faso. Mr. Duras has an abundance of international mining experience, having served as Vice President of Finance and Administration at S.C. Rosia Montana Gold Corporation, a mineral exploration and mining development company based in Romania, and more recently working in the resource sector based in Seville, Spain as CFO. Mr. Duras has a Bachelor of Administration from Lakehead University and is a Certified Professional Accountant.
JOAQUIN MERINO, P.Geo managing director, spain & director	Mr. Merino is a professional geologist with 25 years of progressive experience in exploration, mining and business development, obtained in the Americas, Asia Pacific and Europe. Previously, Mr. Merino was President and Director of Emerita Resources, and VP Exploration for Primero Mining Corp. Mr. Merino previously held the positions of Vice President Exploration for Apogee Silver and exploration manager for Placer Dome at Porgera Mine, in PNG. Earlier in his career Mr. Merino worked as exploration geologist in different roles in Spain for Cominco Resources and Placer Dome, and in Chile, Peru and Venezuela for Hecla Mining and other exploration Canadian companies. Mr. Merino holds a Master degree in Sciences from Queens University (Ontario), and a Bachelor degree in Geology from University of Seville (Spain). Mr. Merino is a member of the Association of Professional Geoscientists of Ontario and a Fellow of the Society of Economic Geologists.
BRIGITTE BERNECHE DIRECTOR	Ms. Berneche is a CPA, CA, with over 15 years of experience operating with public companies in the mining and publishing sectors, as well as experience with large accounting firms, specializing in corporate tax. Since 2014, she has dedicated her time to a grass roots charity she created which provides financial assistance to families with children with cerebral palsy. She holds an Honours B.A. from the University of Toronto and sits on the board of Labrador Uranium Inc.
SOO-WHAN KIM, CPA, CA CHIEF FINANCIAL OFFICER	Mr. Kim has over 12 years of experience working in the resource sector in senior finance positions of publicly traded companies. Mr. Kim serves as the Corporate Controller of Consolidated Uranium and Latitude Uranium. He previously held roles as Director of Treasury & Planning at Americas Gold & Silver and Corporate Controller at Andean Precious Metals and Polar Star Mining. Mr. Kim began his career at BDO Canada where he worked with a variety of companies. Mr. Kim is a Chartered Professional Accountant (CPA, CA) and holds a Bachelor of Commerce from the Ted Rogers School of Management at Toronto Metropolitan University.
GIOVANNI FUNAIOLI, EurGeol vice president exploration	Mr. Funaioli is a professional geologist with over 30 years of experience in mineral exploration for precious and base metals, in a variety of geological environments and mineral deposit systems. Mr. Funaioli previously held positions which included project geologist at Bolivar Goldfields, MK Gold-Arlo Resources, Hecla Mining and Bolivar Gold, as well as acted as exploration manager for Gold Mines of Sardinia, Medoro Resources, LGL, Newcrest Mining and Perseus Mining. Mr. Funaioli was also technical manager for Gold Fields, strategic project manager for Gran Colombia Gold, and VP Exploration for Royal Road Minerals. Mr. Funaioli has led the identification and discovery of multimillion ounce gold resources, including Choco 10 in Venezuela and the discovery of its satellite VBK deposit. Mr. Funaioli holds a Master's degree in Geological Sciences from University of Pisa, Italy, and is Member of the Australasian Institute of Mining and Metallurgy, the Society of Geology Applied to mineral deposits, EurGeol of the European Federation of Geologists, a Fellow of the Society of Economic Geologists (and a Qualified Person as defined by National Instrument 43-101.
BRIANNA DAVIES LEGAL ADVISOR	Corporate securities lawyer with over 15 years of experience working as corporate secretary and legal counsel to various publicly traded exploration, development, near production and production phase mining companies. Broad range of international experience in the mining industry having held roles with companies with projects in North America, South America, Russia, Australia, Mali, Ethiopia and Burkina Faso. Juris Doctorate from the University of Toronto, Faculty of Law in 2005 and an Honours B.A in Economics from McMaster University in Hamilton, Canada in 2002. Native English speaker, proficient in French.
TARA ASFOUR INVESTOR RELATIONS	Ms. Asfour is an experienced executive consultant with over 10 years of management, investor relations, communications experience, specialized in resource capital markets. Ms. Asfour holds a Master's degree in Business Management, Financial Markets Certificate from Yale University and Certificate in Alternative Investments from HBS. As Chief Development Officer at Fairgreen Capital Partners, Ms. Asfour has led over US\$550 million worth of fundraising and strategic development initiatives. Ms. Asfour is currently Director of Investor Relations for Fancamp Exploration, previous roles include Director of Business Development at Central America Nickel Inc., Director of Investor Relations at Auxico Resources and Red Pine Exploration, as well as Communications Director at Dominion Water Reserves Inc. Ms. Asfour holds a certificate from the Institute for Governance (IGOPP) Certification in Governance, Ethics in Business Environment and Corruption Prevention.



# PERU - Well Positioned Cu-Mo Project on a Prolific Metallogenic Belt

- **Peru** is one of the world's premier mining jurisdictions, hosting 3/10 largest copper mines in the world and remains the world's 2nd largest copper producer; mineral exports represent ~64% of the country's total exports. Peru's vast geological potential, mineral reserves, stable investment regime and low costs make it an attractive global mining jurisdiction; +70 Canadian mining firms are currently active in Peru, together, they control nearly \$10 billion in assets.
- Western Metallica's Caña Brava Project is a significantly sized copper-molybdenum project comprised of 8 exploration concessions for a total of 5,700 hectares, well located near Hudbay's Llaguen Cu-Mo project, in the La Libertad Department of northern coastal Peru, only 74 km from Trujillo.
- The Caña Brava Project (optioned for 100% acquisition) has evidence of a cluster of approximately 3 partially eroded porphyry centres (Luz Maria, Caña Brava 1, Caña Brava 2), and a geological target in the order of a potential 500-1,000 Mt of above average grade mineralized rock.
- Caña Brava's Luz Maria prospect has an alteration footprint comparable to other major porphyry projects of Peru, and WMS has commenced a first drill program, of which an initial 3-holes, 1,056 metres of drilling has been completed at its Luz Maria porphyry prospect; the alteration footprint of the system extends over an area of at least 2.7 km by 1.5 km, while the drilling area covers only 5% of the total.

The Caña Brava Project is located on one of the less explored metallogenic belts in Peru.

Luz Maria (44Ma), a porphyry prospect, is the same age as some of the main porphyry deposits located in Southern Peru such as Constancia, Antapacay, Las Bambas, and Cotabambas.

Recent work defined a WNW-ESE trending, 10-kilometre, unexplored structural corridor of porphyry-related targets, of which Luz Maria was the first to be drill tested







# CAÑA BRAVA - Highly Prospective Copper-Molybdenum Project on Prolific Porphyry Belt in Peru



#### **LOW ELEVATION**

1,300 metre ASL average elevation



#### PROXIMITY TO THE COAST

Industrial port of Salaverry (~40km SW)



#### NO INDIGENOUS COMMUNITIES



#### **NO AGRICULTURE ACTIVITIES**



#### **SURFACE AGREEMENT SIGNED**

Supporting the drilling permitting for Luz Maria



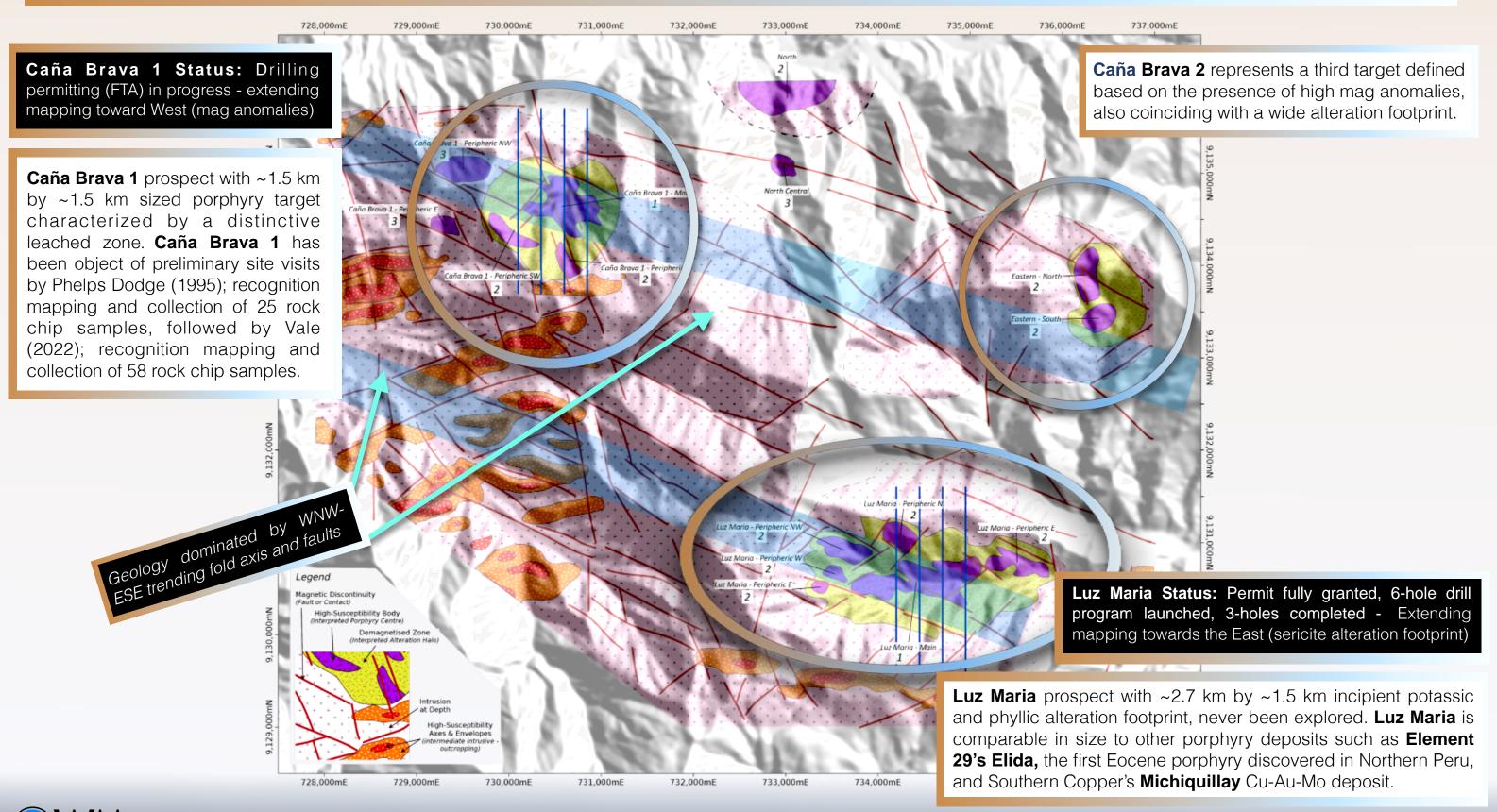
#### **FTA APPROVED**

Drilling permitting approved for 19 platforms at Luz Maria





### PROJECT SCALE DRONE-BORNE MAG - High magnetic susceptibility related to intrusive with zones of demagnetization

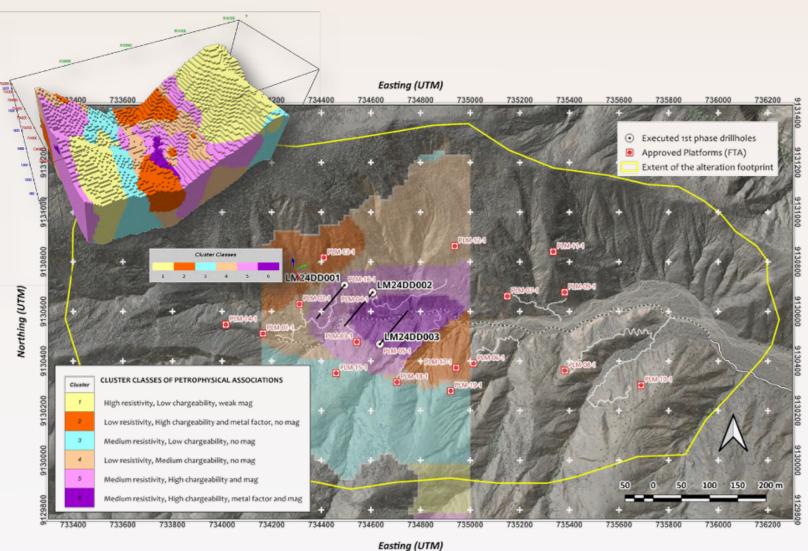




#### LUZ MARIA EXPLORATION PROSPECT

#### DRILL PROGRAM HIGHLIGHTS

- Drilling to date has confirmed the presence of a major, complex Cu-Mo porphyry system and homogeneous copper and molybdenum grades throughout, with multiple intrusion phases, and multiple alteration and mineralization events observed in both the intrusive and siliciclastic sedimentary rocks
- I 3 diamond drill holes completed at the Luz Maria prospect all intersected broad intervals of strongly altered intrusive rocks, with well-developed potassic, phyllic and sodic alteration assemblages
- Drill holes **LM24DD001** and **LM24DD002** drilled to a depth of 396.1 metres and 329.7 meters respectively, intersected biotite-altered and mineralized diorite host rock with continuous and homogeneous grades averaging 400 ppm Cu and 100 ppm Mo
- Drill hole **LM24DD003** intercepted a strongly altered quartz-monzonite intrusion considered a host rock of the porphyry system. The intensity of the potassic alteration increases with depth overprinted by sericite. Grades are still very homogenous averaging 300 ppm Cu and 80 ppm Mo. The increasing pyrrhotite veining at depth, a possible source of the mag and chargeability anomaly, is currently interpreted as related to increased temperatures and reducing conditions likely indicating proximity to the hotter, inner zones of the system
- Best result obtained so far is **1.8 metres at 0.2% Cu**, from **LM24DD002** at 146.7-148.50 metres, within a zone featuring high-density pyrrhotite-chalcopyrite veining as well as semi-massive >25% sulphide dissemination





HOLE_ID	Easting	Northing	Elevation	Azimuth	DIP	EOH
LM04DD001	704 404	0 100 706	1 400	000	6F	206.10
LM24DD001	734,494	9,130,706	1,430	220	-65	396.10
LM24DD002	734,607	9,130,677	1,394	220	-60	329.70
LM24DD003	734,636	9,130,468	1,369	40	-60	330.45
					Total	1,056.25



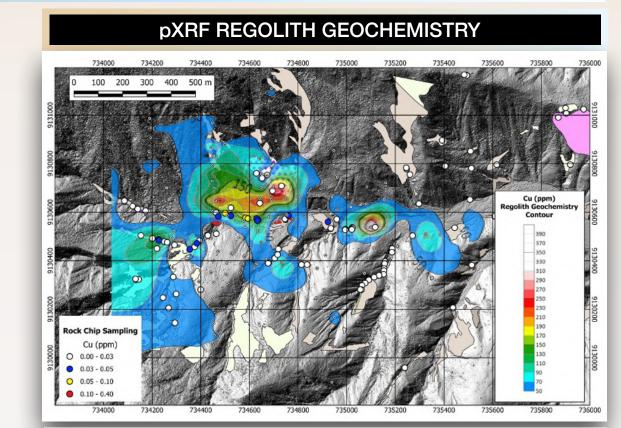


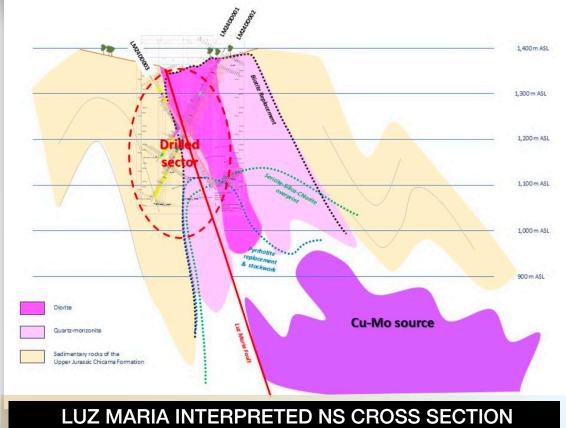
#### **LUZ MARIA EXPLORATION PROSPECT**

- Located on the SE sector of the Caña Brava Project, no records of previous recognition or exploration activities on the Luz Maria sector
- Well-preserved, Cu-Mo porphyry target with multiple mineralized intrusion events and defined by a ~2.7 km by ~1.5 km phillic to incipient biotite-replacement alteration footprint
- Increase in sulfide content and the change from disseminated pyrrhotite dominated mineralization in drill holes LM24DD001 and LM24DD002, to a stockwork of sulfide (pyrrhotite-pyrite-molybdenite-chalcopyrite) veinlets in drill hole LM24DD003, suggests an eastward vector towards a hotter centre of the porphyry system
- The first step scout drilling program only tested to a maximum depth of approximately 300 vertical metres and 300 metres on strike along the 2,700-metre-long major axis of the alteration footprint identified to date

#### PREVIOUS WORK

- 126 rock chip and 46 diamond-sawn channel samples collected; consistent anomalous grades up to 0.07% Cu and 0.06% Mo from multi-phase intrusions
- Confirmation of **multiple-phases intrusions** host Cu and Mo-sulfide mineralization averaging 500 ppm Cu and 200 ppm Mo
- Anomalous Cu, averaging 300ppm, from the Chicama Formation quartz sandstone
- Cu regolith anomalies are open to West, anomalies are then possibly centred on the porphyry plugs, potentially confirming the system is preserved







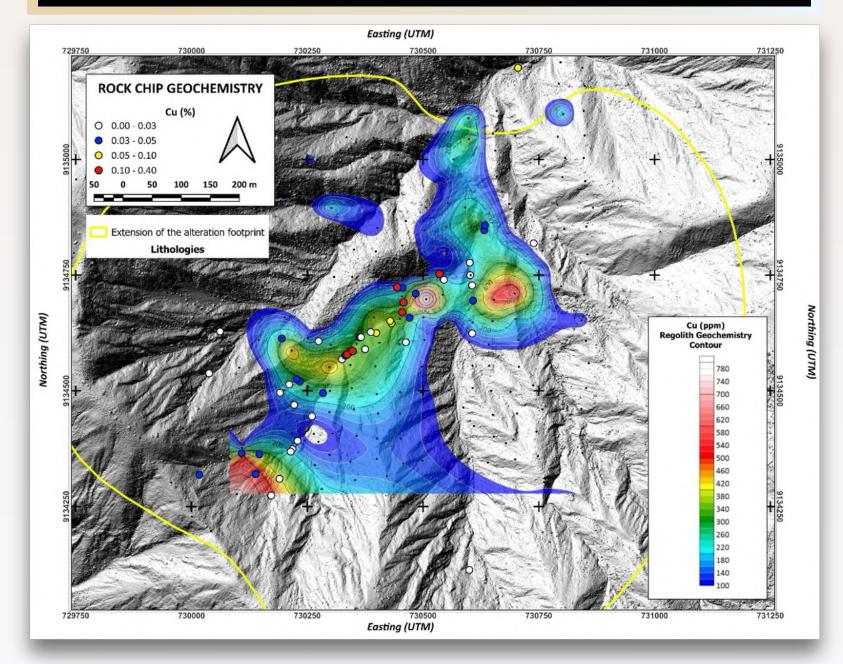
## **CAÑA BRAVA 1 EXPLORATION PROSPECT**

- Located on the NW sector of the Caña Brava Project
- Well-preserved, unexplored, ~1.5 km by ~1.5 km sized porphyry target characterized by a distinctive leached zone with goethite and hematite box works
- Environmental permitting in progress for drilling permit (FTA), est. Q1-2025

#### PREVIOUS WORK

- 53 rock chip samples confirmed grades up 0.4% Cu
- Diamond sawn channel sampling confirmed results up to 0.3% Cu from the intrusive rocks
- 6 intrusive pulses have been identified
- Regolith Cu anomalies are open to West, and Mo anomalies are centered on the mag anomalies
- Wide leach-cap sector coincides with the interpreted mag anomalies
- Several highly-prospective porphyry targets outlined coinciding with Cu-Mo anomalies

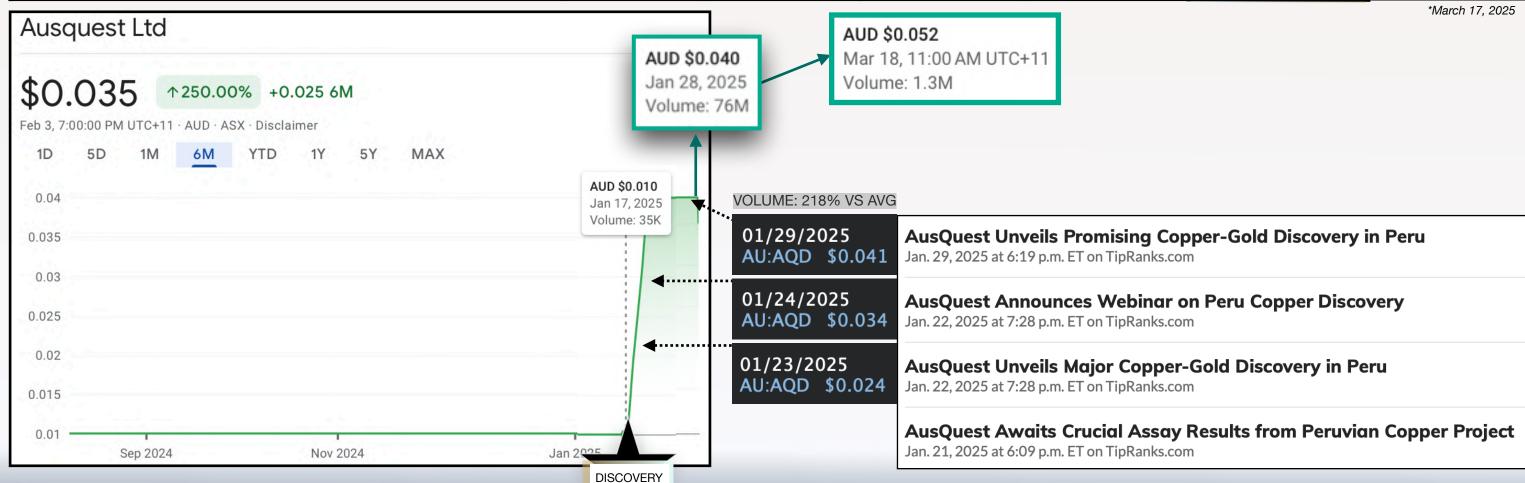
#### pXRF REGOLITH GEOCHEMISTRY





# CASE STUDY: AUSQUEST LTD. - Cangallo Porphyry Copper Project

POTENTIAL FOR GROWTH BASED ON KEY MARKET COMPARABLE WITH PERUVIAN COPPER PROJECTS							
Company	Ticker	Price (C\$/share)	YTD Perf.	Shares (M)	Mkt. Cap C\$M	Cash C\$M	
Western Metallica Resources Corp. Caña Brava Project located in La Libertad Department of northern coastal Peru, only 74 km from Trujillo and ~10km from Hudbay's Llaguen deposit. Caña Brava is a Cu-Mo project comprised of 3 partially eroded porphyry centres including Luz Maria, currently the subject of a drill program.	TSXV:WMS	\$0.03	-50%	82.5	<b>\$2.1</b>	\$0.5	
AusQuest Ltd. Cangallo porphyry copper project is located approximately 20km west of the Cerro de Fierro Project, in the Chala region of southern Peru. On January 23, 2025, AusQuest announced assay results from the first 2 drill-holes at Cangallo, which have confirmed the presence of a large-scale porphyry copper-gold system and a significant new discovery.	ASX:AQD	\$0.052	420%	1,338	\$51	\$1	







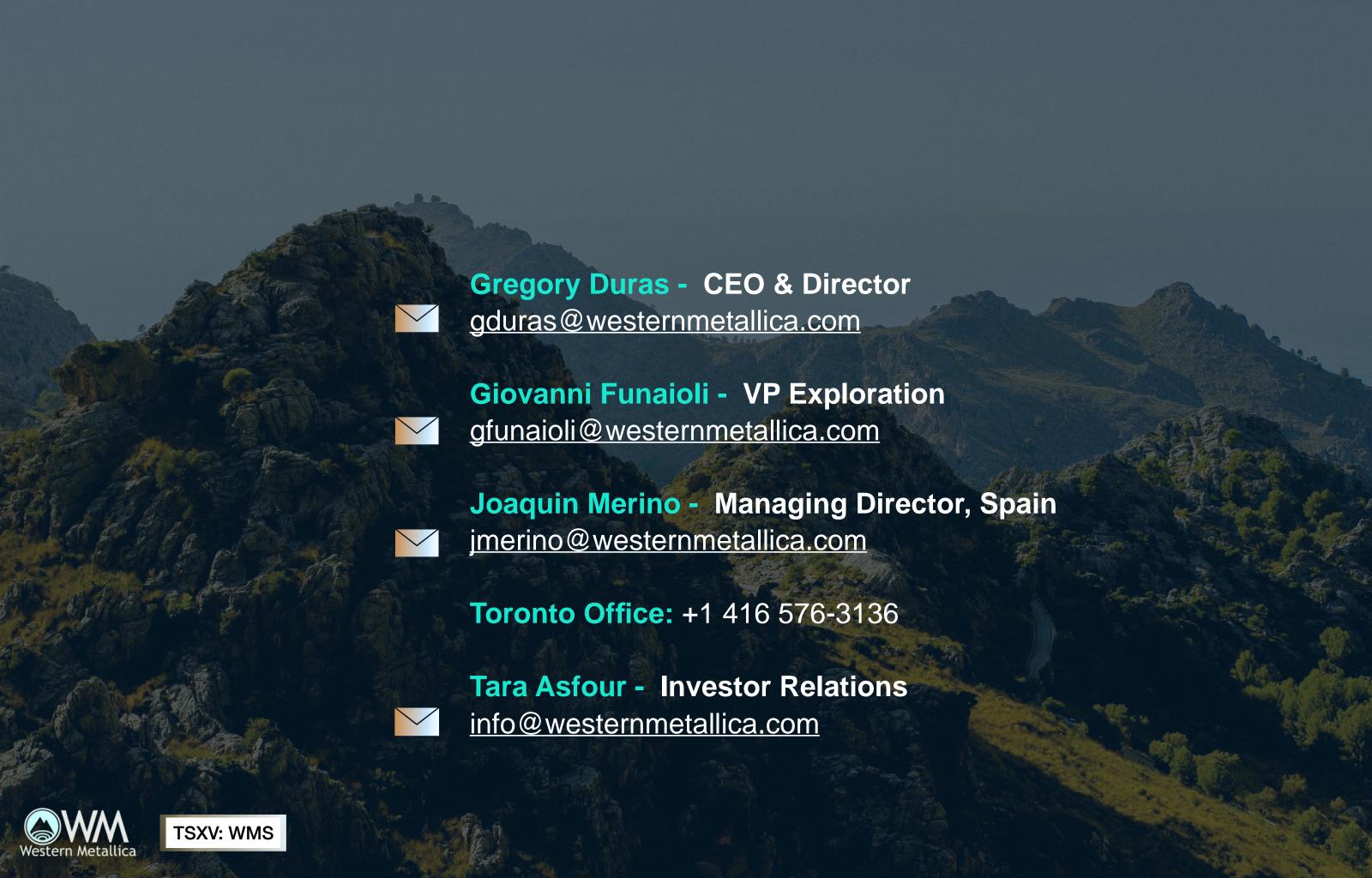
# SPAIN ASSETS - Prolific Past Producing Cu Project and Well-Positioned Au Assets

- Spain is a mining-friendly jurisdiction primed for exploration due to a rich geology that has given rise to over 1,000 known mineral deposits and 100 active exploration projects, with a pro-mining regional administration and transparent mining law.
- Nueva Celti Project; Past producing mine with head grades reported at commercial grade Cu, located on the Ossa Morena geological belt of Andalusia. Nueva Celti hosts ~1,250 hectares of historical Cu mineralization, highly strategic due to the amount of regional and historic data, with infrastructure on and adjacent to the property.
- WMS completed ~1,517 metres of drilling to date at Nueva Celti, with results including 4.55 metres at 2.6% Cu in NCDD001, 26.05 metres at 1.5% Cu in NCDD002, 7.40 metres at 0.6% Cu in NCDD003, 1.65 metres at 1.7% Cu and 5.95 metres at 0.7% Cu in NCDD004; confirming the presence of mineralized intercepts reported by the 'Asturian de Zinc'.
- Penedela Gold Project; Ibias district, located at the southern edge of the Navelgas Gold Belt and is comprised of ~1,900 hectares (482 hectares granted) and characterized by on-strike ~750-metres of continuous gold mineralization.
- **Valledor Gold Project;** 9 km from Penedela, the "Gold Valley" property comprised of ∼3,500 hectares, covers a 6-km long corridor where several ancient roman gold mining workings are located.
- Sierra Alta Project; Asturias, enclosed in the Navelgas Gold Belt, encompassed a 9-km long mineralized corridor, totaling ~2,500 hectares, that comprises several ancient roman gold mining workings.

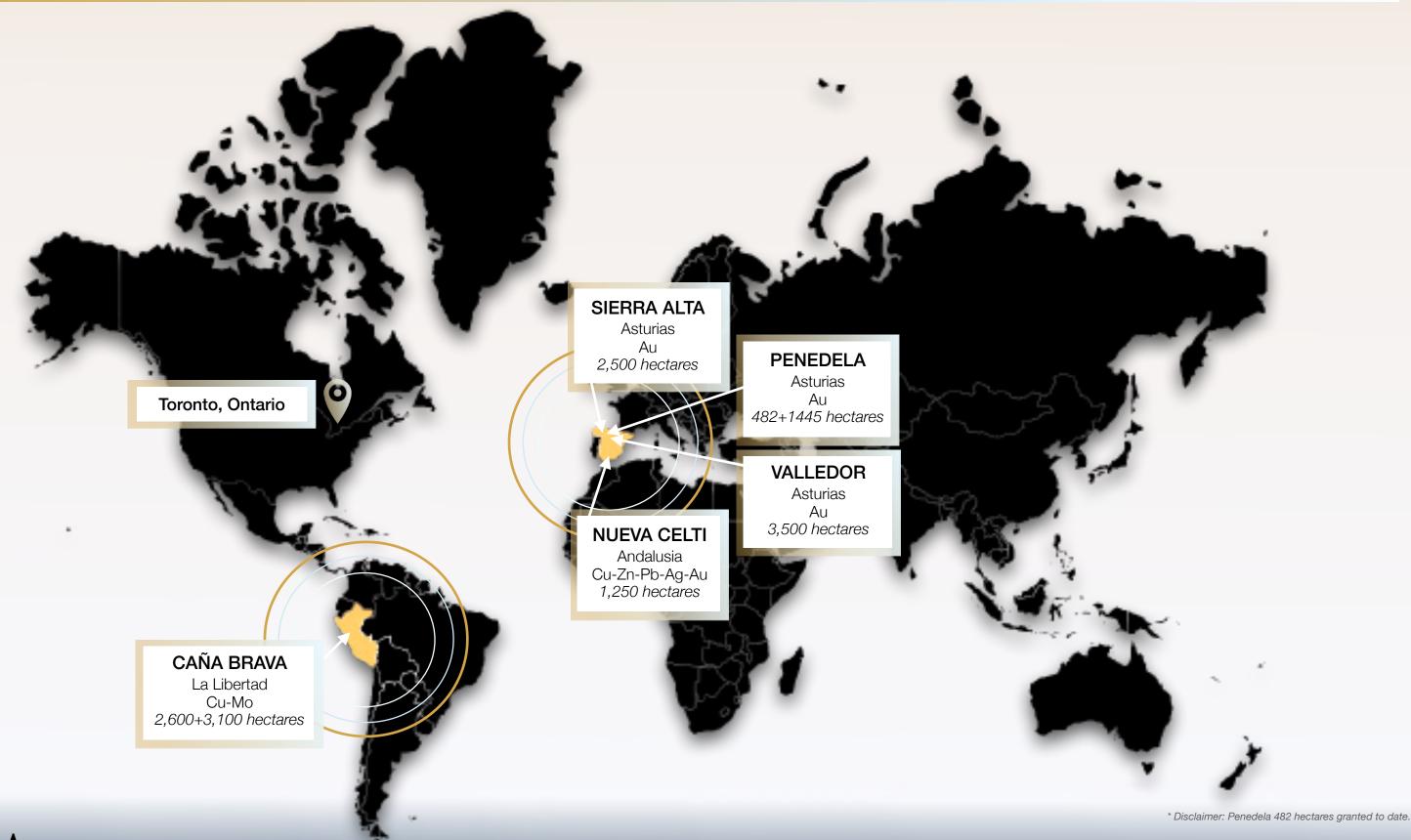
<sup>\*</sup> WMS has 100% ownership of 2 gold projects in Asturias; Penedela (subject to 2% NSR on 500-hectares) and Valledor, and 1 copper project located in Andalusia; Nueva Celti. The Company has an additional gold property; Sierra Alta, located in Asturias (55% interest). \* Readers are cautioned that the Rio Narcea Gold Mines Ltd., Emerita Resources Corp. and any other historical records have not been independently verified by a qualified person and should not be relied upon as current. Additional work is required for the historical work to be verified and incorporated into a current mineral resource estimate.







# **CORPORATE OVERVIEW** - Developing a Highly Prospective Copper Asset Portfolio



# MARKET COMPARABLES

POTENTIAL FOR GROWTH BASED ON MOST COMPARABLE DEPOSIT								
Company/Deposit	Mt	Cu(%)	Mo(%)	Au(g/t)	Ag(g/t)	Zn(%)	CuEq(%)	
Western Metallica Resources Corp: Caña Brava Project								
Element 29 Resources Inc: Elida Cu-Mo Deposit	253	0.37	0.05	0.00	3.3	0.11	0.56	

POTENTIAL FOR GROWTH BASED ON KEY MARKET COMPARABLES WITH PERUVIAN COPPER PROJECTS								
Company	Ticker	Price	12-Mo	Shares	Mkt. Cap	Cash		
		(C\$/share)	Perf.	(M)	C\$M	C\$M		
Western Metallica Resources Corp.	TSXV:WMS	\$0.03	-50%	82.5	\$2.1			
AusQuest Ltd: Cangallo porphyry copper project is located approximately 20km west of the Cerro de Fierro Project	ASX:AQD	\$0.04	300%	1,130	\$39.5	\$1		
Element 29 Resources Inc: 4 porphyry copper projects in Perú including Elida Cu-Mo porphyry 19,749 ha deposit	TSXV:ECU	\$0.47	176.4%	119.8	\$56.4	\$2.5		
<b>DLP Resources:</b> Two porphyry Cu-Mo projects in Peru; Aurora and Esperanza	TSXV:DLP	\$0.18	-48.5%	97.5	\$21.7	\$4.3		
Latin Metals: 4,000-ha Lacsha Cu-Mo porphyry Project is one of three large-scale Cu projects being explored in Peru	TSXV:LMS	\$0.075	-6.2%	109.7	\$8.2	\$0.03		
Camino Minerals Corp: Drill program commenced in January 2025 for 1,200m at Los Chapitos Cu Project in Peru	TSXV:COR	\$0.29	314%	209.3	\$10.1	\$1		
Forte Minerals Corp: Exploring 100% owned Esperanza project, a Cu-Mo porphyry asset located in the Paleocene belt of Southern Peru	CNSX:CUAU	\$0.25	47%	50.1	\$12.5	\$1.4		
Hannan Metals Ltd: Copper-gold porphyry discovery announced at Previsto Central prospect within 100%-owned Valiente Project in Peru.	TSXV:HAN	\$0.78	333%	120.4	\$93.9	\$2.5		

<sup>\*</sup> Source: As of February 4, 2025 and respective public company disclosures \* Source: Element 29 Resources Inc Elida Project Resource

